Disposition of Property by Deed – North Carolina State University

ISSUE OVERVIEW

NC State is requesting approval of disposition by deed to the Department of Transportation of four properties located on Brickhaven Drive for the I-440 Expansion project. The four properties on Brickhaven Drive are the primary properties that will be affected by the I-440 expansion project. Additional dispositions required to support the I-440 expansion project will be presented at a future date.

The four properties are located at the southwest corner of the intersection of I440 and Hillsborough Street and include the following:

512 Brickhaven Drive 510 Brickhaven Drive 516 Brickhaven Drive 520 Brickhaven Drive

The total acreage is approximately 4.2 acres. The I-440 expansion project will require the demolition of a portion of an existing parking lot and two buildings located at 516 Brickhaven Drive and 520 Brickhaven Drive. The total appraised value of the Brickhaven Complex is approximately \$6.5 million, which will revert to NC State by statute, to remedy the impact from the project. NC State will use the funds to provide replacement parking spaces and to renovate space in an existing building to accommodate the faculty and staff that will be displaced by the demolition.

RECOMMENDATION

It is recommended that the Board of Governors approve this request.

STATE OF NORTH CAROLINA DEPARTMENT OF ADMINISTRATION

DISPOSITION OF REAL PROPERTY

Institution or Agency: North Carolina State University

Date: September 9, 2019

The Department of Administration is requested, as provided by GS 146-28 to dispose of the real property herein described by (sale), (lease), (rental), or (land exchange):

Assent to reallocation

This disposition is recommended for the following reasons:

The subject property is being acquired by the Department of Transportation as part of the I-440 Expansion Project (STIP Project No. U-2719).

Description of Property: (Attach additional pages if needed.)

The subject property is located on West Campus and encompasses portions of 512 Brickhaven Drive, 510 Brickhaven Drive, 516 Brickhaven Drive, and 520 Brickhaven Drive. The final quantity, description and exact location of the reallocated property will be determined by survey and is expected to be approximately +/- 4.2 acres.

Estimated value: \$6,500,000.00

Where deed is filed, if known: Wake County Register of Deeds

If deed is in the name of agency other than applicant, state the name: N/A

Rental income, if applicable, and suggested terms: N/A

Funds from the disposal of this property are recommended for the following use:

Pursuant to Section 34.4, S.B. 99, 2017 Reg. Sess. (NC 2017), compensation for any impact from the I-440 Expansion Project to lands allocated to North Carolina State University shall be deposited in the university's account and shall be used to remedy the impact from the I-440 Expansion Project.

Action recommending	this transaction	was taken	by the	Board of	Trustees at	its meeting
held on	, 2019			()		

Signature / Canly Work Chancellor

TRANSMITTAL OF REQUEST FOR ACQUISITION/DISPOSITION OF REAL PROPERTY

Form		Preparation		
Number:	PO-2	Date:	9/9/2019	

Request: Assent to reallocation of property being acquired by the Department of Transportation as part of the I-440 Expansion Project (STIP Project No. U-2719).

Institution	NORTH CAROLINA STATE	UNIVERSITY
RECOMMENDED	BY CHANCELLOR, NCSU	W.M. Woolcom (Chancellor's Signature)
	BY COMMITTEE ON AND PROPERTY	(Chairman's Signature)
RECOMMENDED NCSU	BY BOARD OF TRUSTEES,	(Chairman's Signature)
RECOMMENDED	BY BOARD OF GOVERNORS	(Secretary's Signature)

DISPOSITION OF REAL PROPERTY

ASSENT TO REALLOCATION

GRANTOR State of North Carolina on behalf of North Carolina State University

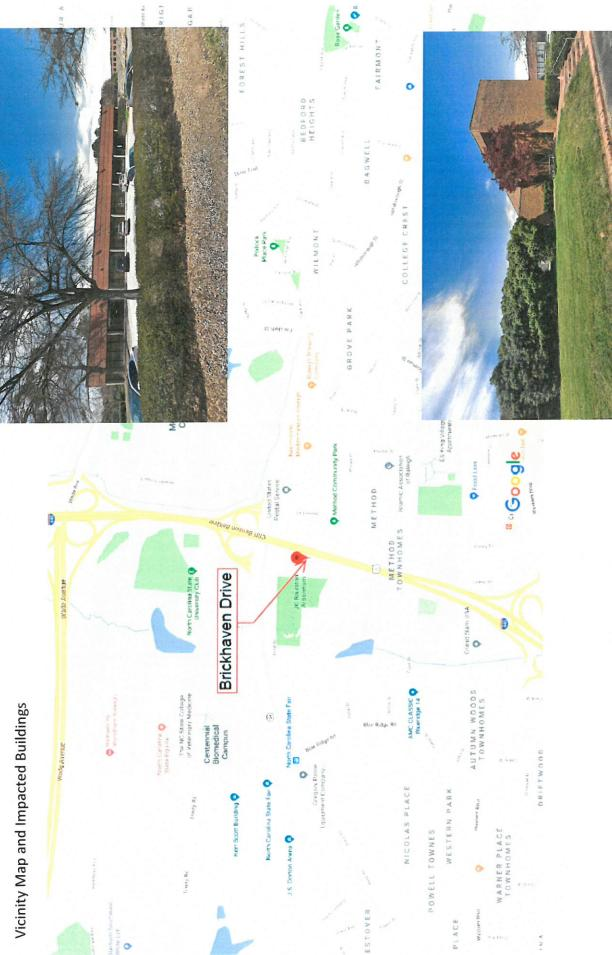
- **GRANTEE** State of North Carolina
- LOCATION 512 Brickhaven Drive 510 Brickhaven Drive 516 Brickhaven Drive 520 Brickhaven Drive
- **SIZE** +/- 4.2 acres
- **RATE** \$6,500,000.00

TERM Permanent

USE The subject property is being acquired by the Department of Transportation as part of the I-440 Expansion Project (STIP Project No. U-2719).



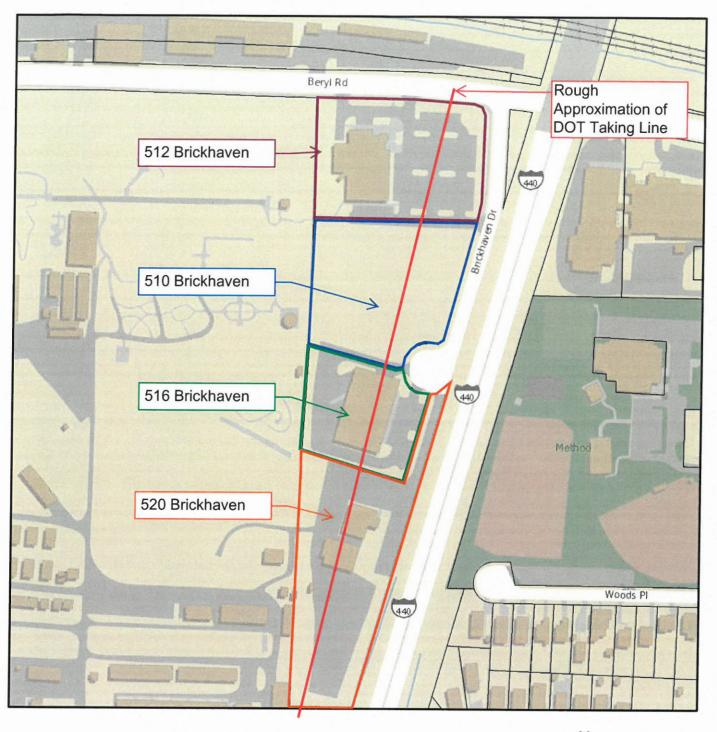
516 Brickhaven Drive

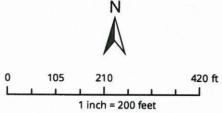


APPENDIX B

520 Brickhaven Drive

APPENDIX B





Disclaimer

Maps makes every effort to produce and publish the most current and accurate information possible. However, the maps are produced for information purposes, and are **NOT** surveys. No warranties, expressed or implied , are provided for the data therein, its use, or its interpretation.